
CEDAR TRAIL VILLAGE PHASE I

	- 1			CURVE	. T∆	BLE			
	CUR	VE LENGT	TH RADIL				IT DIDEOLTO	W	_
	CT					TANGE			
		169.88			5"	85.26	S75'44'55"	W 169.5	6
	C2	262.8		0 18'56'3	4"	132.63	N88'39'30"	W 261.6	4
	C3	493.48		09'24'3	53"	247.30	\$83.53,30,	E 492.9	3
	C4	252.62	995.0		.9"	127.00	N8119'22"		
	C5	23.91	825.0			11.96	S71'06'02"	W 23.9	
	- C6	100.62				50.37	3710002	W 23.9	
	C7	416.39					\$75*25'30"	W 100.5	
					9-1	213,49	S8573'12"		7
	C8	498.41			3"	249.77	\$83'53'30"	497.8	5
	C9	. 182.81	965.00	10'51'1	5 *	91.68	N8370'09"1	W 182.5	
	C10	71.87	51.80	79"30"1	7"	43.08	N37'59'23"		
	C11	82.44	825.00	05'43'3	1"	41,25	S87'54'46"\		
	C12	65.07	825.00		-	32.55			
	C13			04310			N86 57 53"		
	C14	65.33	825.00			32.58	N82"26'12"\	V 65.31	
		14.13	825.00	00'58'5	3"	7.06	N79'40'40"\	14.13	
	C15	51.22	2975.0		1.	25.61	\$79*40'49"	51.22	
	C16	65.29	2975.0	011527	7"	32.65	\$80*48*08*		_
	C17	65.27	2975.0	0175'25	57	32.64	S82'03'34"	65.27	
	C18	65.23	2975.00		"	32.62			
	C19	65.19	2975.00			32.60	\$83"18'58"		_
	C20						584'34'19"E	65.19	
		65.14	2975.00	017516		32.57	S85"49"37"E	65.14	
	C21	65.06	2975.00	017511		32.53	S87'04'51"E	65.06	
	C22	46.15	2975.00	00'53'20)"	23.08	S88'09'06"E	46.15	\neg
	C23	18.82	1025.00	01'03'07		9.41	N88*04'13"W	18.82	-
	C24	65.19	1025.00	03'38'36		32.60	N85'43'20"W	65.18	\neg
	C25	65.56	1025.00		-	32.79	NOS 45 20 W	03.18	_
	C26	47.63	1025.00				N82'04'05"W	65.54	_
						23.82	N78'54'17"W		الن
	C27	5.13	3000.00		-	2.56	S03:05'10"W	5.13	_7
•	C28	8.24	3065.90	00'09'14		4.12	N03'33'20"W	8.24	\neg
	. C29	129.23	250.00	29'37'03		66.09	N76'34'53"W	127.80	-
	C30	194.45	3000.00	03'42'50		97.26	S01'46'33"E		\dashv
	C31 ·	210.72	3040.90		× †	105.40	101-70 33 E	194.42	-
	C32	79.56	250.00	03'58'13			N01"38"51"W	210.67	_
				1874'00'		40.12	N10'42'59"W	79.22	
	C33	252.69	180.00	80'25'59	- 1	152.20	S39'52'44"E	232.44	_]
	C34	19.48	2000.00	00"33"29		9.74	S80"22"28"E	19.48	\neg
	C35	284.85	3025.00	05'23'43	•	142.53	S00'56'06"E	284.75	⊣.
	C36	208.98	3015.90	03*58'13'	-	104.53	N01"38"51"W	208.94	_
	C37	135.10	205.00	37*45'30'	-	70.10			-
	C38	23.84	2025.00	00'40'28'	-	11.92	S18'32'30"E	132.67	4
	C39				+		S80'25'58"E	23.84	_
		15.12	1975.00	00'26'20	1	7.56	\$8018'53"E	15.12	_1
	C40	18.19	155.00	06"43"28"	`	9.11	S76'43'59"E	18.18	7
	C41	61.41	1112.71	03'09'43'	•	30.71	N83'05'55"W	61.40	7
	C42	30.58	20.00	87'36'10"		19.18	N55'34'09"W	27.69	_
	C43	42.30	20.00	12170'49'	-	35.48	N30'43'33"E	34.85	⊣ .
	C44	31.09	20.00	89"04"01"	.	19.68	\$55,08,24,4	28.05	
	C45	39.06	20.00	111'54'17'	-	29.60			4
	C45	65.00	1090.71	03"24"52"	_	32.51	\$29"28"41"E	33.14	4
	C47	65.00	1090.71	1 03 24 32			N84"58'24"W	64.99	_
	C48			03'24'52"	+-	32.51	N88'23'17"W	64.99	_
		50.91	1090.71	02"40"27"		25.46	S88*34'04"W	50.90	
- 1	C49	95.97	1112.71	04'56'31"	4_	48.02	'S89"42'06"W	95.94	┚
	C50	61.13	1112.71	03'08'53"	_	30.58	N8675'13*W	61.13	7
- 1	C51	64.99	2711.00	01"22"25"		32.50	\$86'57'38"E	64.99	7
	C52	64.98	2711.00	01,22,24		32.49	S85*35'14"E	64,98	7
ı	C53	64.98	2711.00	01"22"24"		32.49	\$84"12"50"E	64.97	ヿ
	C54	54.96	2711.00	01"22'23"		32.48	S82'50'27"E	64.96	٦.
i	C55	61.01	2689.00	0178'00"	T-	30.51	583'26'19"E	61.01	╡
1	C56	61.05	2689.00	0178'03"		30.53	\$84*44*21*E	61.05	٦.
- 1	C57	61.06	2689.00	01"18'04"	\pm	30.53		61.06	-{
ı	C58	53.60	2711.00				S86 02 24 E		4
- 1	C59			01*07'58*		26.80	NB9"02"21"E	53.50	4
- 1		64.98	2711.00	01"22'24"		32.49	\$89'42'28"E	54.98	┙
Į.	_C60	64.99	2711.00	01"22"25"	1 :	32.50	\$88*20'03*E	64.99	7
L	C61	61.05	2689.00	0178'03"		30.53	S87'20'27"E	61.05	1.
- 1	C62	61.01	2689.00	01"18"00"	1	30.51	S88"38"29"E	61.01	٦ ١
- 1	C63	60.96	2689.00	0117'56"		30.48	S89 56 27 E	60.95	4
· t	C64	43.98	2689,00	00"56'13"		21.99	Magrec'sorte		4
. 1	C65	11.35	1445.21	000010		5.67	N88'56'29"E	43.98	4
- }	C66			00"27'00"			S88'41'52"W	11.35	4
- 1		65.00	1445.21	02'34'37"		32.51	N89'47'20"W	64.99	Ţ
- 1	C67	65.00	1445.21	02'34'37"		32.51	N8712'43"W	64.99	_
L	C68	19.84	1467.21	00'45'29"		9.92	\$88'51'36"W	19.84	1
L	C69	63.01	1467.21	02'27'38"	ւ:	31.51	N89'31'20"W	63.00	1
- [C70	28.26 28.79	111.00	14'35'19"		14.21	N87'55'26"E	28.19	٦.
Г	C71	28.79	1445.21	01"08"29"		4.40	N85"21"10"W	28.79	1
r	C72	31.19	2711.00	00.39,33,		5.60	S81*49'29"E		1
H	C73	33.71	1090.71	01'46'16"			201 42 Z2 E	31.19	-
+	C74					6.86	N82"22"50"W	33.71	4
-		24.11	111.00	12'26'34"		2.10	\$86'32'53"E	24.06	1
L	C75	6.05	89.00	03'54'08"		3.03	S86"43"59"E	6.06	1
Ĺ	C76	89.89	1467.21	03'30'36"		4.96	N86'32'13"W	89.87	1
	C77	60.70	2689.00	01"17"36"	3	0.35	S82*08'31"E	60.70	1
П	C78	0.44	1112.71	00"01"21"	(0.22	N81"30"23"W	0.44	1
Г	C79	11.40	89.00	07"20"21"		5.71	S89'05'59"E	11.39	1
-	C80	1.85	255.00			0.93			1
-				00'25'00"			N69"50"07"E	1.85	1
-	C81	12.89	285.00	02'35'32"	<u> </u>	5.45	N70"55"23"E	12.89	Į
L	C82	27.19	20.00	77*53'54*	1	6.17	S45'33'47"E	25.15	
L	C83	31.48	20.00	9010'46"	2	0.06	S50"23"53"W	28.33	
г	C84	6.01	189.00	01'49'22"		3.01	N83'36'03"W	6.01	l
_	C85	3.89	211.00	01'03'25"				3.89	
-	C86	4.95	200.00	01"25"07"	'		N83'59'02"W		
· 	C87			01 43 07		.48	N83'48'11"W	4.95	1
-		24.63	50.00	2813'39"		2.57	N14'06'49"E	24.38	i
\vdash	C88	38.54	20.00	110"25"19"		8.79	N5572'40"E	32.85	
L	C89	19.55	20.00	56'00'23"		0.64	\$28'00'11"E	18.78	
L	C90	104.09	275.00	21'41'14"		2.68	N17°27'27"W	103.47	
	C91	61.62	275.00	12'50'16"		0.94	N75'59'49"W	61.49	
Π,	C92	31.63	20.00	90'36'04"		0.21	S4478'11"W	28.43	
۳	C93	31.63	20.00	90'36'04"			S45'05'45"E	28.43	
-	C94	16.49	149.00	06'20'34"			NE 4'00' 47"		
\vdash	C95	18.69	171.00	06 15 45		.35	N54'08'43"W	16.49	
-	C96	5.73	365.00				N54*06*19*W	18.68	
-	300 1	0.79	300.00	00 53 57		.00	N50"31"28"W	5.73	

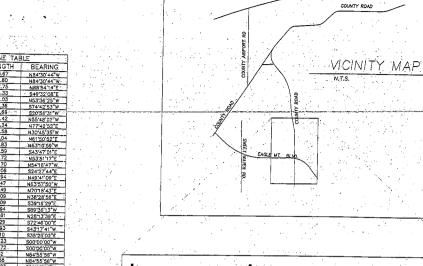
ENGINEERING, INC.

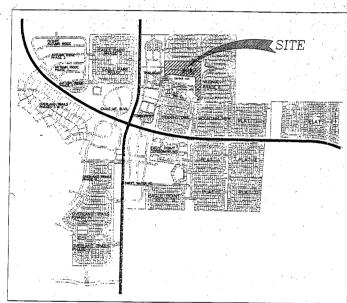
P.O. BOX 189 HEBER, UT 84032 (435) 654-0939

CIVIL/STRUCTURAL/ARCHITECTURAL\LAND SURVEYING









PHASE 1 NOTES

MINIMUM LOT FRONTAGE = 60.00 FEET
MINIMUM LOT SIZE = 7.061 SF
TOTAL RESIDENTIAL LOTS = 45
TOTAL ATRACHED S. F. LOTS = 20
TOTAL ACRES = 21.83
AVERAGE LOT SIZE = 9.030 SF
TOTAL ACREAGE IN LOTS = 11.02
TOTAL ACREAGE IN STREET = 5.44
TOTAL ACREAGE FOR PUBLIC USE = 3.77
TOTAL ACREAGE FOR PUBLIC USE = 3.77
TOTAL ACREAGE FOR PUBLIC USE = 0.40
TOTAL ACREAGE FOR MEROVED PARK = 0.40
TOTAL ACREAGE FOR MEROVED PARK = 0.40

OWNER/DEVELOPER:

SUBDIVISION NAME:

TYPE OF DEVELOPMENT: SINGLE FAMILY RESIDENTIAL

M & J DEVELOPMENT, L.L.C. ATTN.: MEL MCQUARRIE P.O. BOX 189 HEBER CITY, UTAH 84032

SHEET 1 OF 2 DRAFTED BY SMT 11/09/00

DWG FILE PATH: \\SDSKPRO\\98319_1\CD\\DATA\PLAT.DWG
DWG SHEET FILE PATH: \\SDSKPRO\\98319_1\CD\\DATA\PLAT.SHT_I.DWG

SURVEYOR'S CERTIFICATE

PHASE 1 BOUNDARY DESCRIPTION

COMMENCING NORTH 8930'03" WEST 1298.49 FEET AND SOUTH 2497.98 FEET FROM THE NORTHEAST CO TOMNSHIP 6 SOUTH, RANGE 2 WEST, SALT UNE BASE AND MERICAN

OFFICE OF STATES OF THE SOUTHEST NOT ORDER THE THROUGH A CENTRAL NAME OF THE SOUTHEST NOT CHARGE SAME AND STATES CHARGE SAME AND STATES CHARGE SOUTH STREAM AND STATES. THE SOUTH AND STATES OF THE SOUTH STATES OF THE SOUTH AND STATES OF THE SOUTH AND STATES. HAMIG A ROUS OF 78.50 PEC.

PAGE SUPPLEMENT ALONG SUD CURVE 44.33 PEET THROUGH A CONTRAL ANGLE OF 31TTIO" (CHARD BEARING AND DETAILORS FOR DOCK BONG SUPPLEMENT ALONG SUD CHRY EXTENSIVE ACCOUNT FOR THE SECONDARY OF A COMPOUND CURVE CONDARY TO THE SECONDARY OF A COMPOUND CURVE CONDARY TO THE SECONDARY OF A COMPOUND CURVE TO THE SECONDARY TO THE SECONDARY AND SECONDARY SUPPLEMENT ALONG SUD CHRY SECONDARY AND SECONDARY SUPPLEMENT SECONDARY SUPPLEMENT SUPPLEMENT SECONDARY SECONDARY SUPPLEMENT SECONDARY SUPPLEM

TANING 21.28, ACRES HORE OR LESS. IIII DATE

OWNER'S DEDICATION

WE THE UNDERSIGNED OWNERS OF ALL THE REAL PROPERTY DEPICTED ON THIS PLAT AND DESCRIBED IN THE SURVEYORS CERTIFICATE ON THIS PLAT HAVE CAUSED THE LAND DESCRIBED ON THIS PLAT TO BE DIVIDED INTO LOTS. STREETS, PARKS, OPEN SPACES, EASEMENTS AND OTHER PUBLIC USES AS DESIGNATED ON THE PLAT AND NOW DO HEREBY DEDICATE UNDER THE PROVISIONS OF 10-0-807 UTAH CODE, WINDOUT CONTROL RESTRICTION OF RESERVATION TO THE TOWN OF BAGLE MOUNTAIN, UTAH CALL STREETS, WATER, SEVER AND OTHER UTUITY MEROVISIONS OF 10-0-100 THE CONTROL OF SALE MOUNTAIN, UTAH CALL STREETS, WATER, SEVER AND OTHER UTUITY MEROVISIONS OF 801-0-100 THE CONTROL OF SALES MOUNTAIN, UTAH CALL STREETS, WATER, SEVER AND OTHER UTUITY MEROVISIONS OF 814-0-100 THE CONTROL OF THE CONTROL OF



ACCEPTANCE BY LEGISLATIVE BODY

THE TUNN COUNCE

TOWN COUNTY OF UTAH, APPROVES THIS SUBDIVISION SUBJECT TO THE CONDITIONS AND RESTRICTIONS

TATED HEREON AND HEREBY ACCEPTS THE DEDICATION OF ALL STREETS, EASEMENTS, AND OTHER

ARCELS OF LAND INTENDED FOR PUBLIC PURPOSES FOR THE PERPETUAL USE OF THE PUBLIC

TOWN COUNTY OF THE PUBLIC COU

BOARD	OF	HEALTH
-------	----	--------

ROVED SUBJECT TO THE FOLLOWING CONDITIONS

FIRE MARSHAL

FIRE MARSHAL LOLD K. Dell-

PLANNING COMMISSION, APPROVAL

APPROVED THIS GT DAY OF AVARCH A.D. 2008, BY THE PLANNING COMMISSION OF EAGLE

TOWN ENGINEER HALL

TOWN ATTORNEY APPROVAL PROVED THIS LE DAY OF THE TOWN ATTORNEY . A.D. 2004 BY THE TOWN ATTORNEY OF EAGLE MOUNTAIN TOWN.

> CEDAR TRAIL VILLAGE PHASE I

